

SECRETARY of TRANSPORTATION

How to use *Interact*VTrans?















http://www.vtrans.org/mid-term-planning/InteractVTrans

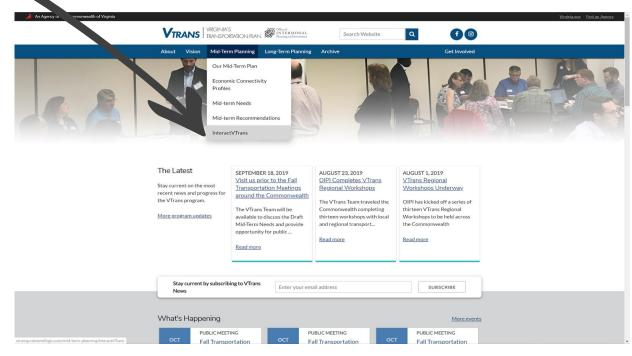


InteractVTrans

To access, go to www.vtrans.org

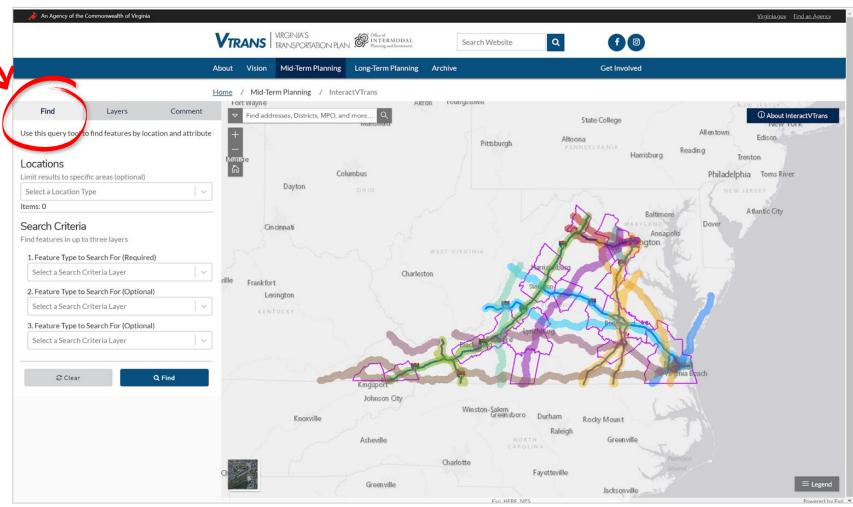
Click Mid-term Planning Tab, and scroll to InteractVTrans in dropdown menu







1. <u>"FIND"</u> - ability to: query, filter, and download VTrans data specific to a city, county, MPO or PDC area and other areas of geographic interest





1. "FIND" - EXAMPLE: In Salem

Construction District,

Need for **Congestion**

Mitigation

AND

Need for Travel Time

Reliability Improvement,

AND

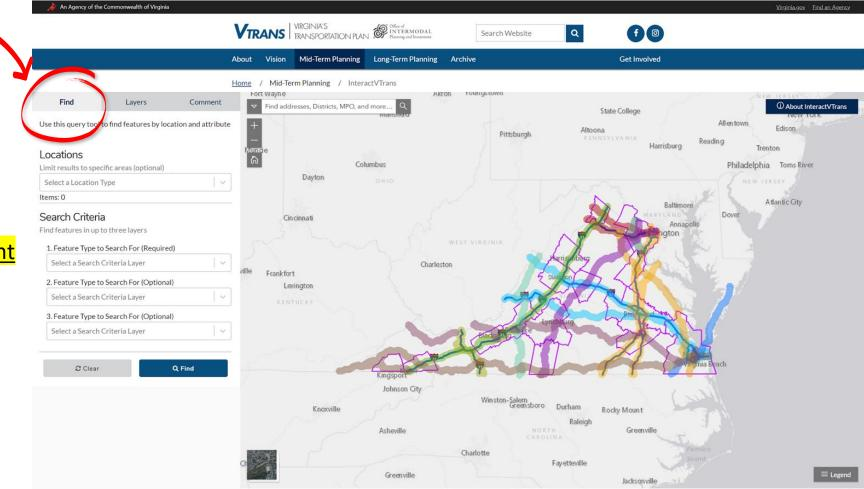
Need for Safety Improvement

AND

Need for Corridor

Preservation

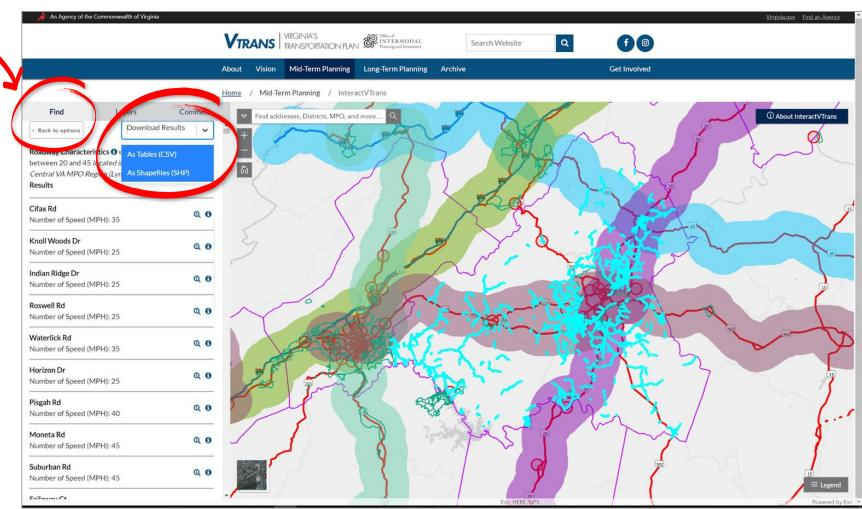
InteractVTrans serves three key functions





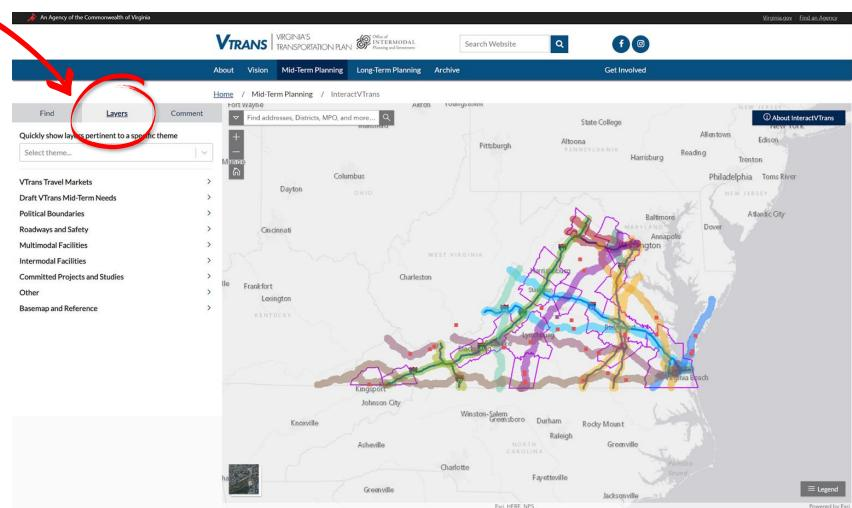
1. <u>"FIND"</u> - download Midterm Needs as a table or as a shapefile

Once the Board adopts
Mid-term Needs, please
ensure that state agency
staff and localities are using
the <u>adopted</u> Mid-term
Needs for development of
SMART SCALE applications



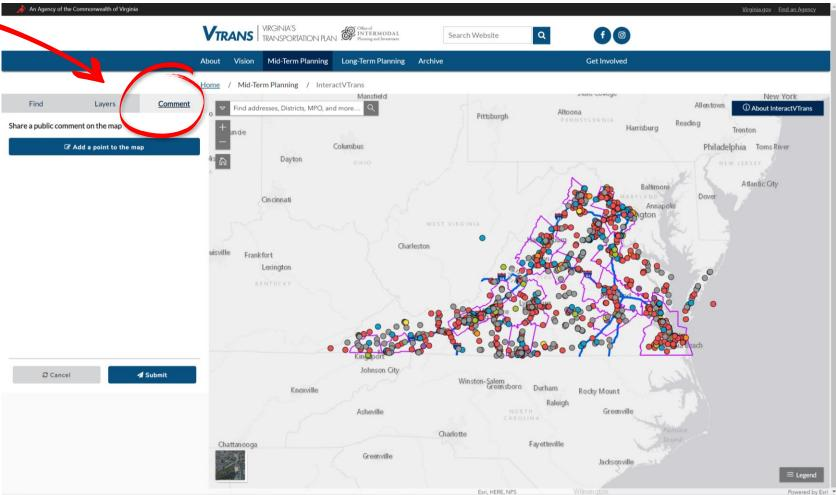


2. <u>"LAYERS"</u> - turn on and off data layers of interest





dropping a point on the map and noting a specific comment or idea





How to use InteractVTrans? | Next Steps

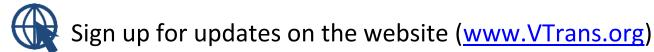
- Please explore datasets for accuracy and completeness
- If you see something unexpected, please let VTrans Team know:
 - comment@vtrans.org
- We expect to make some changes and refinements before Commonwealth Transportation Board action is requested in December 2019



How to use InteractVTrans? | Questions

OIPI Staff Contact Information:

| Name | Phone | Email |
|----------------------|--------------|--|
| Jitender Ramchandani | 804.786.0868 | Jitender.Ramchandani@oipi.Virginia.gov |
| Katie Schwing | 804.786.2362 | Kathryn.Schwing@oipi.Virginia.gov |
| Chris Wichman | 804.786.2366 | Chris.Wichman@oipi.Virginia.gov |





Follow our Instagram Page (<u>www.instagram.com/VTransVirginia</u>)







