

SECRETARY of TRANSPORTATION

VTrans Update

Virginia Statewide Bicycle and Pedestrian Advisory Committee (BPAC)

Chris Wichman, OIPI

January 29, 2019













AGENDA

- Relevant Resources
- Noteworthy Items
- Methods to access the 2019 VTrans Mid-term Needs
- Demonstration and Q&A



RELEVANT RESOURCES

- Please utilize the following resources for more in-depth background information:
 - Recording: VTrans Needs Assessment Overview (<u>Weblink</u>)
 - Recording: Urban Development Area Needs (<u>Weblink</u>)
 - Overview: VTrans Mid-term Needs webpage
 - Recording: VTrans Draft Mid-term Needs and InteractVTrans Overview (<u>Weblink</u>)
- General VTrans Information to share with other interested stakeholders:
 - Recording: What is VTrans? (<u>Weblink</u>)
 - Recording: What are the VTrans Needs? (<u>Weblink</u>)





2019 MID-TERM NEEDS



CTB approves Methodology and accepts 2019 VTrans Mid-Term Needs

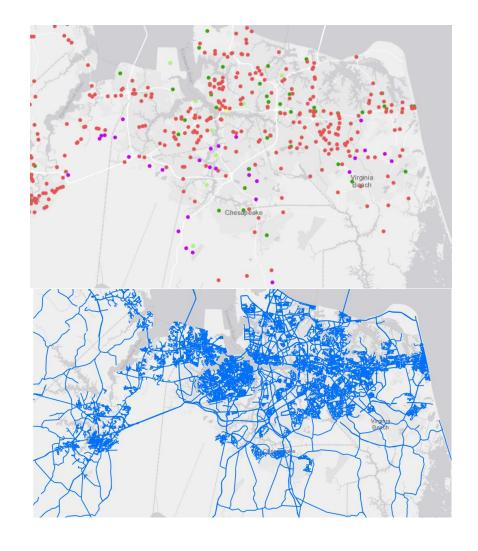
- Through data-driven Needs assessment over 80 million data points were processed
- If a data point is found to be inconsistent with the Commonwealth Transportation Board (CTB) approved 2019 Mid-term Needs Identification Methodology, the approved methodology takes precedent.





2. Method of Analysis and Presentation

- Needs are more specific and assigned to:
 - Nodes: Intersections, Rail Stations, Activity Center Centroid, Industrial and Economic Development Area.
 - Segments: Congestion, Reliability, Transit Access, Non-motorized Access, etc.





3. Consider taking a comprehensive view of the Mid-term Needs

- There is one document per Construction District for Mid-term Needs. It includes Needs for CoSS, RN, UDA, and Safety
- Mid-term Needs can be viewed across travel markets and need types.
 - Example: Identify segments that have both, Need for Safety Improvement AND Need for Bicycle Access
 - Example: Identify segments that have both, Need for Transit Accessibility Improvement for Equity Emphasis Areas AND Need for Sidewalks



4. Needs are not solutions

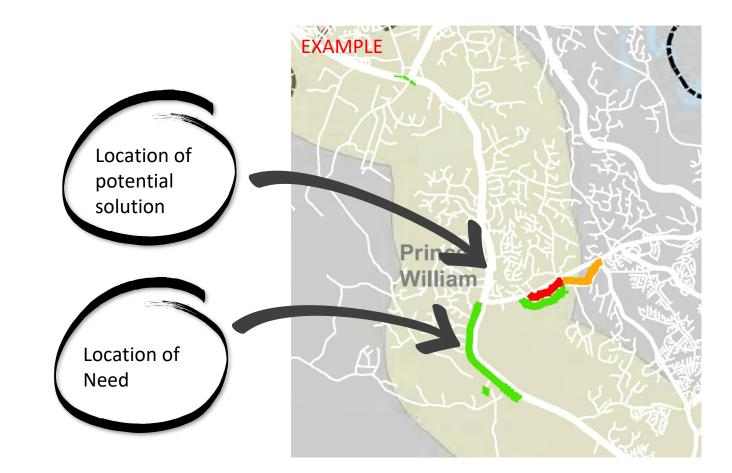
A highway Congestion or Reliability
Need may also be addressed by rail or transit



Source: Potomac Local



- 5. Location of a Need may not necessarily be same as the location of the solution
 - A solution to a Need may be elsewhere on the same facility or on a parallel facility







MID-TERM NEEDS | METHOD TO ACCESS NEEDS


1. Print-ready Documents

- Executive Summary and maps showing Mid-term Needs
- Methodology Report
- Available by Nine (9) Construction Districts on VTrans website:
 - VTrans Mid-term Needs webpage
- Targeted at: Users who prefer hard copies







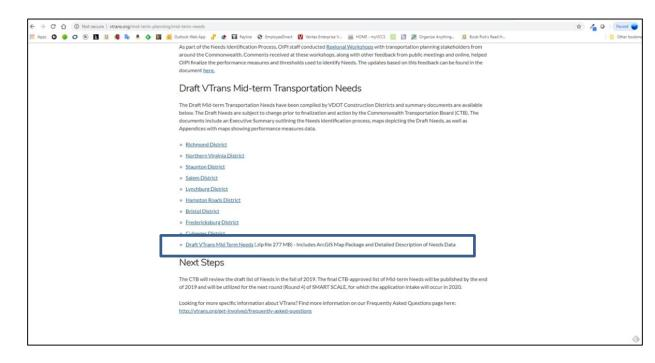




MID-TERM NEEDS | METHOD TO ACCESS NEEDS

2. Database to download

- ArcGIS Map Package, description of fields (nodes and segments), and Guide to InteractVTrans
 - ArcGIS Map Package includes all Midterm Needs: Congestion, Reliability, Safety, UDA, IEDA, etc.
 - Available as one zip file on VTrans website:
 - VTrans Mid-term Needs webpage
- Targeted at: Power users who have access to ArcGIS and want to build customized queries and develop maps



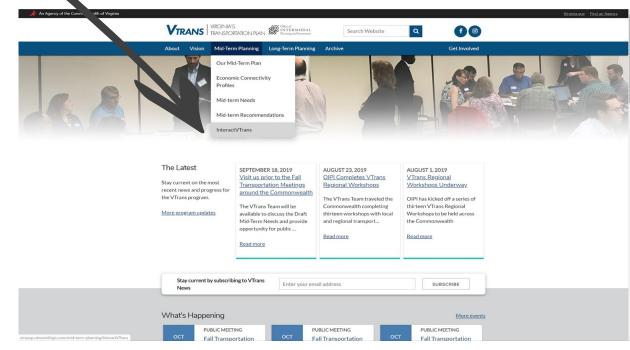


MID-TERM NEEDS | METHOD TO ACCESS NEEDS

3. <u>Interact</u>VTrans

User: Like ability to zoom in and out







MID-TERM NEEDS | Q&A AND DEMONSTRATION



*Interact*VTrans



QUESTIONS/DISCUSSION

OIPI Staff Contact Information:

Name	Phone	Email
Jitender Ramchandani	804.786.0868	Jitender.Ramchandani@oipi.Virginia.gov
Katie Schwing	804.786.2362	Kathryn.Schwing@oipi.Virginia.gov
Chris Wichman	804.786.2366	Chris.Wichman@oipi.Virginia.gov



Sign up for updates on the website (www.VTrans.org)



Like our Facebook Page (<u>www.facebook.com/VTransVirginia</u>)



Follow our Instagram Page (www.instagram.com/VTransVirginia)







