VTrans:

Virginia's Statewide Multimodal Transportation Plan

Kick-off VTrans Update

RV-TPO TTC Meeting

Thursday, January 10th, 2019

Katie Schwing, AICP
Senior Transportation Planner
Office of Intermodal Planning and Investment (OIPI)


















WHAT IS VTRANS?

- VTrans is Virginia's Multimodal Transportation Plan.
 - Provides a backdrop for consistent and coordinated performance-based transportation planning between federal, state, regional, and local agencies.
 - Performance-based, multimodal, long-range plan that is coordinated with MPO's and other stakeholders.
 - Includes a Needs Assessment
 - Updated at least every four years
 - VTrans has a statewide perspective and is not a compilation of local or regional plans



OIPI's ROLE in VTRANS



OIPI assists the Commonwealth Transportation Board in the Development of VTrans.



REVIEW OF VTRANS2040

 Vision, Goals, Objectives and Guiding Principles were approved by CTB in December 2015



- Needs approved by CTB in December, 2015
- Recommendations approved by CTB in January, 2018
- Implementation Plan approved by CTB in December, 2018



REVIEW OF VTRANS2040

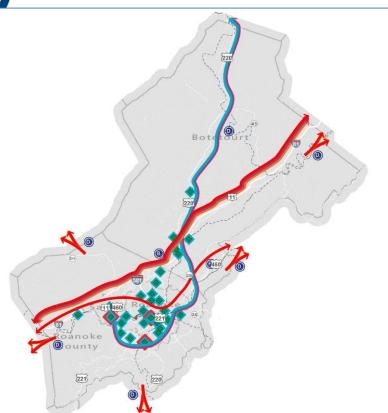
- Needs Assessment
 - Used a ten-year horizon
 - Identified needs by Travel Market:
 - Corridors of Statewide Significance
 - Regional Networks
 - Urban Development Areas (UDA's)
 - Safety (PSI's)
- Recommendations
 - Needs from the above categories were consolidated into one set of needs
 - Projects and studies were identified that could address those needs, and they were tiered (prioritized) based on analysis and local input



See <u>VTrans.org</u> for reports



REVIEW OF VTRANS2040 (Regional Network Needs)



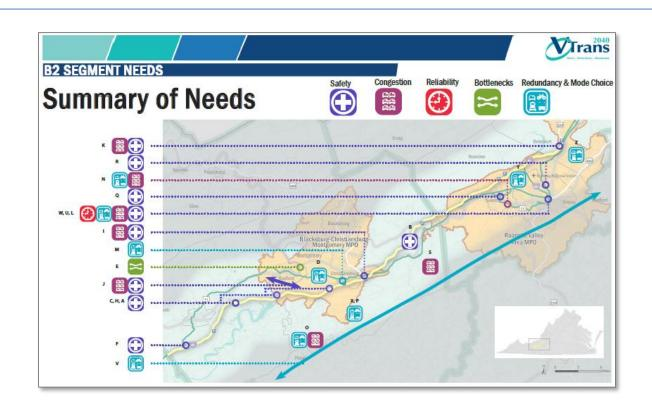
A.	Walkable/Bikeable Places
B.	US I-81/US 11 Reliability
C.	Regional TDM
D.	Inter-Regional Network Connectivity
E.	Regional Mode Choice
F.	US 460 Reliability and Bottleneck Relief



REVIEW OF VTRANS2040 (COSS Needs)

"Crescent Corridor"

- I-81
- U.S. 11
- I-581
- Norfolk Southern Crescent Corridor
- Short Line Railroads
- Roanoke Regional Airport

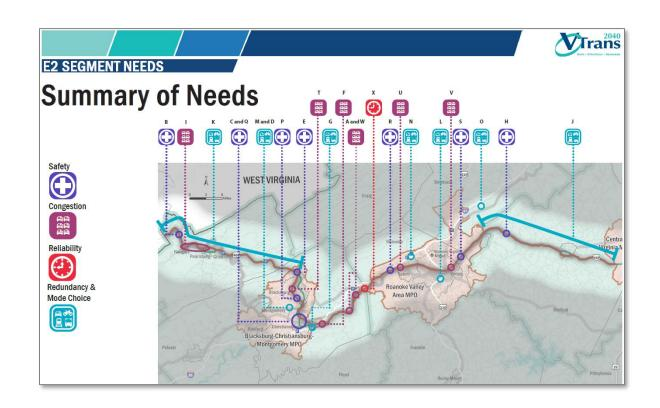




REVIEW OF VTRANS2040 (COSS Needs)

"Heartland Corridor"


- U.S. 460
- Norfolk Southern Heartland Corridor
- Roanoke Regional Airport





REVIEW OF VTRANS2040 (UDA Needs)

- City of Salem
- City of Roanoke
- Roanoke County
 - Town of Vinton
- Botetourt County





REVIEW OF VTRANS2040

Current Uses

- Vision, Goals & Objectives, and Guiding Principles
 - Overall reference for transportation planning at the state, regional, and local level
- Needs Assessment
 - SMART SCALE (Applications for SMART SCALE must show that they address one of more VTrans Needs in order to be screened in (move on to scoring)

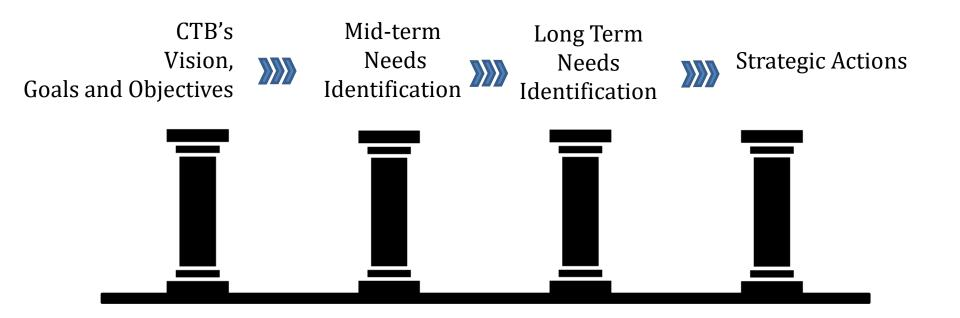


VTRANS UPDATE KICK-OFF

- Major components
- Key modifications from VTrans2040
- Expected outcomes
- Tentative timeline
- Stakeholder Involvement



MAJOR COMPONENTS





MAJOR COMPONENTS (Vision, Goals, and Objectives)

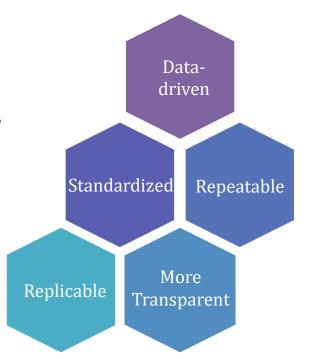
- CTB to review and reaffirm their overall direction for transportation planning & policy
- Vision to be informed by:
 - Scientific public survey
 - Vulnerability assessment
 - Trends, opportunities, and challenges:
 - Demographics and land use
 - Technology
 - Financial
 - Economic



MAJOR COMPONENTS (Mid-term Needs)

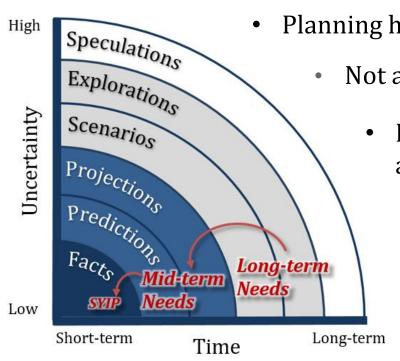
- Planning horizon: 0- 10 years
- CTB to adopt a policy for needs identification
 - Define "transportation need"
 - Review of VTrans need categories (e.g. CoSS, RN, UDA, Safety)
 - Utilize adopted Performance Targets, new measures or Key Performance Indicators (KPIs)
- Adoption of the mid-term needs by December 2019
 - Inform SMART SCALE Round 4

Ensure that methods are:





MAJOR COMPONENTS (Long-term Needs)



- Planning horizon: 10+ years
 - Not an attempt to predict, but to be prepared
 - Develop three scenarios, associated needs and revenue impacts
 - Establish connection between midterm and long-term needs
 - Finalize by 2020

MAJOR COMPONENTS (Strategic Actions)



- Develop strategic actions for Board's consideration:
 - Policy options and recommendations
 - Priorities for project planning activities



KEY MODIFICATIONS



- VTrans Update aims to:
 - Identify challenges and opportunities associated with trends
 - Provide a more complete picture for transportation investments
 - Convey trade-offs and opportunity cost associated with policy options
 - Relative return on investments



THEMES (Key Modifications)



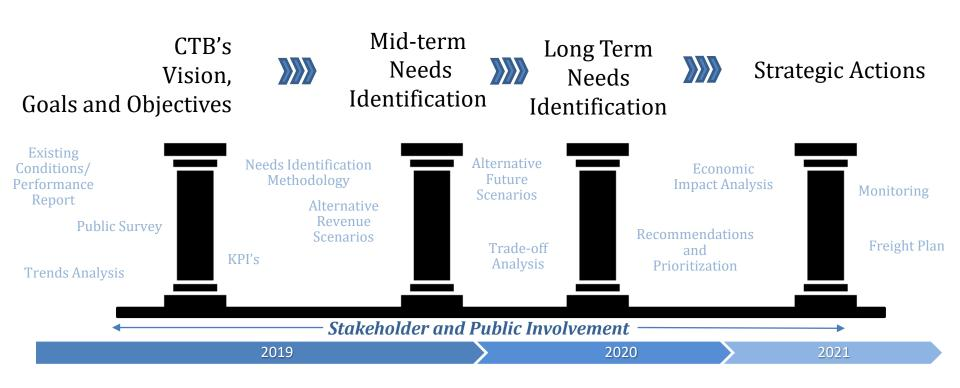
Image Source: USDOT

- Resilient Transportation Infrastructure
- Smart Transportation
 Infrastructure
- Smarter Investments

 Increase awareness among public and local agencies



KEY MILESTONES





STAKEHOLDER INVOLVEMENT

- With MPO's
 - Presentations at MPOs and PDCs throughout the Commonwealth
 - Fall/Winter 2018-19:
 - Kick-off/Approach
 - Spring 2019:
 - Review Existing Conditions & Trends (to inform Vision)
 - Review Economic Profiles
 - Discuss Needs Identification Methodology
 - Fall 2019:
 - Review Draft Mid-Term Needs
 - Informal updates and notifications
 - MPO-initiated discussions



STAKEHOLDER INVOLVEMENT

- With the Public
 - Spring 2019:
 - Scientific Survey to gauge opinions, attitude, and preferences towards transportation issues
 - Public meetings in all nine CTB districts
 - Continued involvement through Spring and Fall Transportation Meetings
 - Active online and social media presence